


Application of Forward Models on LM output to exploit Remote Sensing Data (Satellite, Radar)

Christian Keil

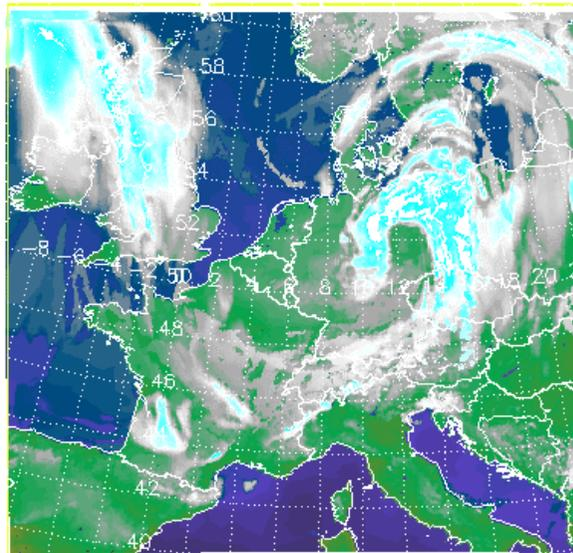
Institut für Physik der Atmosphäre, DLR Oberpfaffenhofen

LMSynSat

IR T_b METEOSAT 2003091100 06:00 UTC

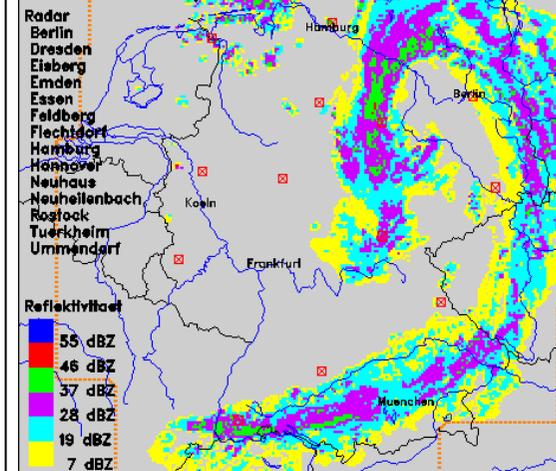


IR T_b predicted by LM using RTTOV 2003091100 006:



SynPolRad

11 Sep. 2003 0600 UTC
Deutscher Wetterdienst
Deutschland Komposit



Institut für
Physik der Atmosphäre

